Scituate Harbor Resiliency Master Plan

Community Forum October 29th, 2019



Scituate Harbor Resiliency Master Plan

Photo: Town of Scituate Harbormaster

Scituate Harbor Resiliency Master Plan

Community Forum Agenda

- Introduction
- Understanding the risks and vulnerability
- Defining the challenges and opportunities
- Action planning: Discussing potential solutions
- Next steps
- Questions and answers and interactive exercise



Introduction

E B Seamon



Sci

Herbor Resiliency Master Plan

Photo: Scituate Harbor Business Association



Task Force Members

- Karen Connolly Board of Selectmen
- **Brad Washburn** *Planning & Development Director*
- **Penny Scott-Pipes** Conservation Commission
- John Murphy Fire Chief
- Kevin Cafferty DPW Director
- Kyle Boyd Coastal Management Director
- Louise Pfund Chairperson Coastal Advisory Commission
- Lynda Ferguson Scituate Chamber of Commerce Board Member
- Michele Wood President of Scituate Harbor Business Association
- **Rick Murray** Waterways Commission
- Sarah Smith Chairperson Scituate Cultural Council
- **Sue DiPesa** Chairperson Economic Development Commission
- **Tom Clark** Scituate Harbor Cultural District Committee Member



MAPC Staff

Josh Fiala AICP AIA LEED AP

Principal Planner



Darci Schofield

Senior Environmental Planner



Christian Brandt

Community Engagement Coordinator



Town of Scituate Staff

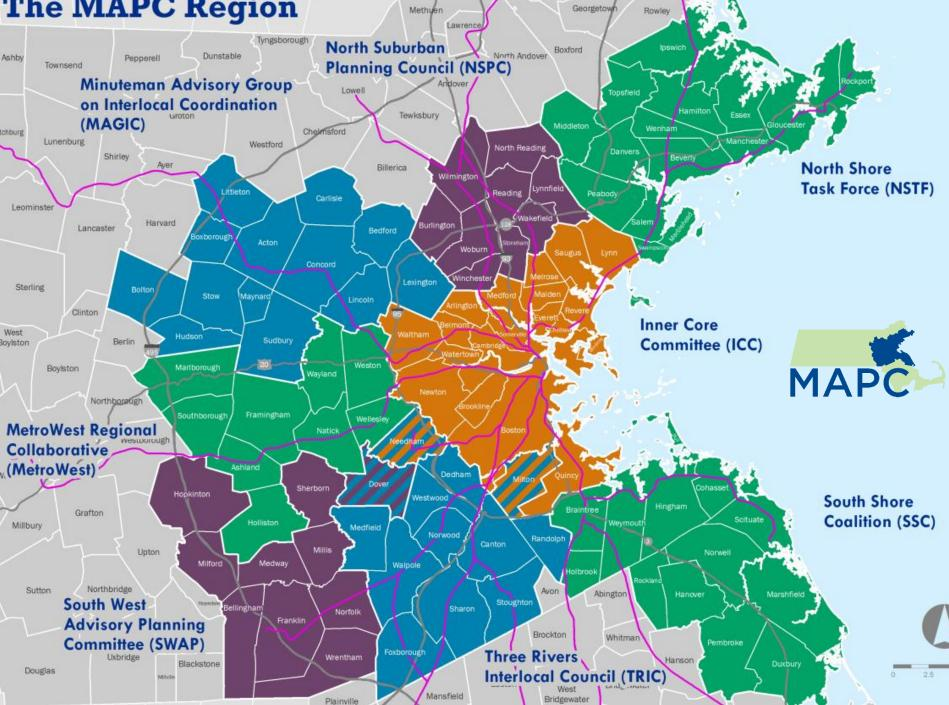
• Kyle Boyd

Coastal Management Officer

• Brad Washburn

Director of Planning and Development

The MAPC Region





PLEASE USE YOUR PHONE (OR PAPER SURVEY)

TO CONNECT TO THE INTERACTIVE SURVEY



TEXT: MAPCMTG TO: 22333

ONCE TO JOIN

Photo: Scituate Harbor Business Association

What is your primary relationship to Scituate Harbor?

Shopper/patron of businesses

Resident (living in the district)

Business/property owner

Water-based business

Water-based recreation

Visitor/land-based recreation

Other

How often do you visit Scituate Harbor?

At least once per day

At least once per week

At least once per month

At least once every few months

At least once per year

Less frequently

What is your main concern for Scituate Harbor?

Businesses, shops, restaurants

Things to do, events, community gathering

Access to the water

Convenient parking

Flood risks

Other

Focus Group Meetings

• (6) Focus Groups (34 individuals):



Front Street (non-water-based) Businesses



Cultural Institutions, Committees, Organizations



Water-based Businesses







Property Owners



Residents



Ucion

VIII

THE P

Photo: Scituate Harbor Business Association

Landic

- THE SEL

Study Focus

This study seeks to identify specific and viable long term **solutions to improve the resilience** of Scituate Harbor.

Solutions can only be identified if we **clearly define the problem** we are trying to solve.

This meeting is an initial step in that process of defining the problem and identifying solutions.

Study Focus

Scope of Work

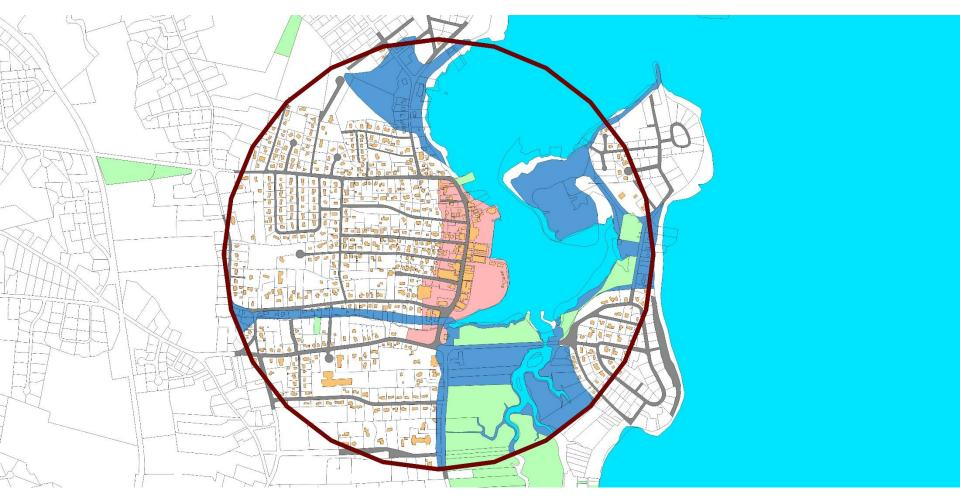
- Task 1: Existing Conditions
- Task 2: Review of Relevant Plans and Policies
- Task 3: Resiliency Assessment and Action Plan
- Task 4: Vision Plan and Zoning Recommendations
- Task 5: Implementation Plan
- Task 6: Community Engagement

Project Outcomes

- Detailed Resiliency Assessment
- Solutions with Synergy Identified
- Project Champions Enabled
- Shared Interests Supported

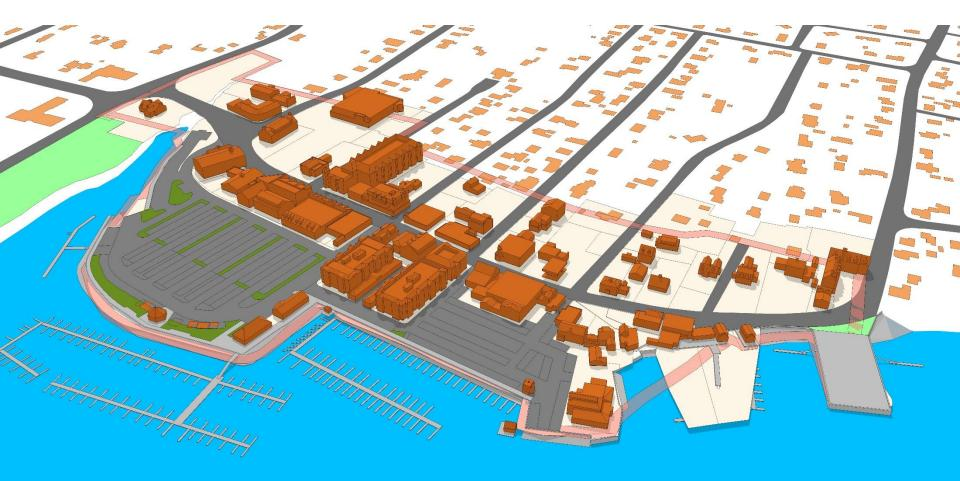


Study Area





Study Area





Study Ared

Maria's Submarine Sandwich Shop

Sent

Rockland Trust

Galley Kitchen & Bar ColePkin

Riva Front S CVS Mill Wharf Cinemas

Old Dock St

Scituate Harbormaster

A Contraction of the second se APALIS A PERSONAL STRATE SOF MULL the inter

Shell = Harb FRANCIO

🕑 Be Well Studios 🕠

ALUGAL E F.

The a los to a tare aloute a HARE BEICHT TERRETA

Mill Wharf

TKO Malley's Sports Cafe

The Inn at Scituate Harbor

Jeric Rd The Bates House

10/29

Study Schedule

Task	Year/Month													
	2019									2020				
	05	06	07	08	09	10	11	12	01	02	03	04	05	06
Task 1 — Existing Conditions				•	1	1	I	I.	1	I	I	I	I	I.
Task 2 – Review of Relevant Plans and Policies				1	I	I		I	I	I	I	I		I
Task 3 – Resiliency Assessment and Action Plan	I	I	I						I	I	I	I		I
Task 4 – Vision Plans/Zoning Amendments			I									I		
Task 5 – Implementation Plan	I.	I	I.	I.	I	I.	I	I	I.	I				
Task 6 – Community Engagement	Preparation and Engagement					More Public-facing Engagement								
Task Force Meetings			I						I					
Community Engagement Meetings	1						I					I		
MAI		 Community Meeting and Board/Committee Presentations Community Open House 												
cituate Harbor Resiliency Master Plan														0/29/



Risk Assessment

Risks (probability and severity)

Environmental

- Sea level rise/storm surge
- Increasing precipitation and severe weather events
- **Stormwater** (capacity, water quality, damage, green infrastructure, backflow)
- Extreme heat (least likely for Scituate Harbor)

Economic

- Property impacts
- Infrastructure impacts (including energy, utilities)
- Climate-driven changes to water-businesses
- Weather and climate disruption to businesses

Social

Disproportionately impacted groups



Solutions

Seituate Harbor Resiliency Current Flood Zones



Scituate Harbormaster

Cole Parkway



FEMA National Flood Hazard Layer Type VE: High Risk Coastal Area X: 0.2% Annual Chance of Flooding

1% Annual Chance Flood

Critical Infrastructure 0 0.075 0.15 0.3 Miles

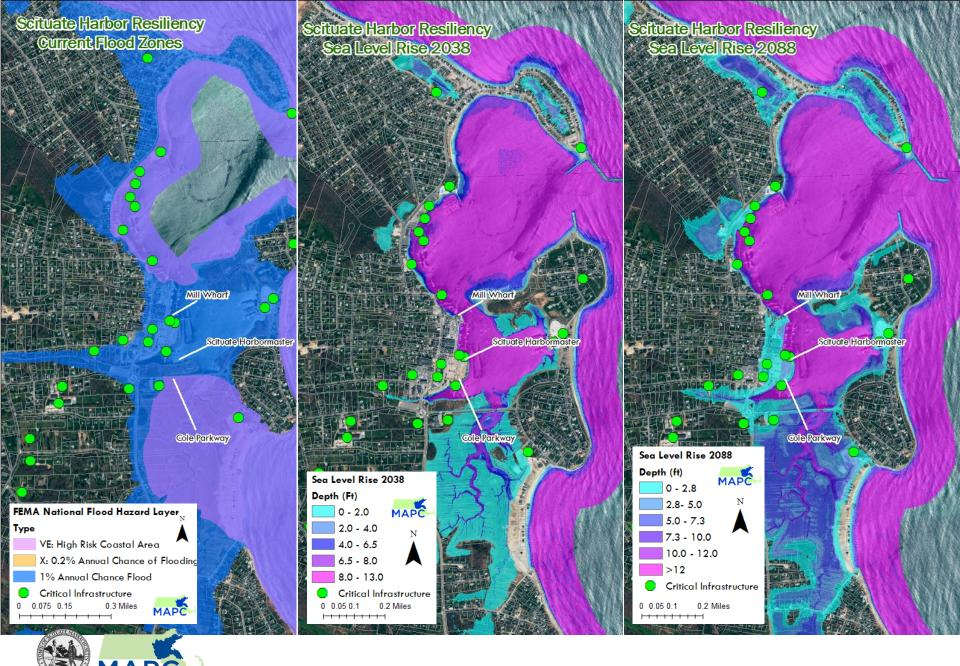


EVERY AND A COMPANY



The Weather Channel

The Weather Channel



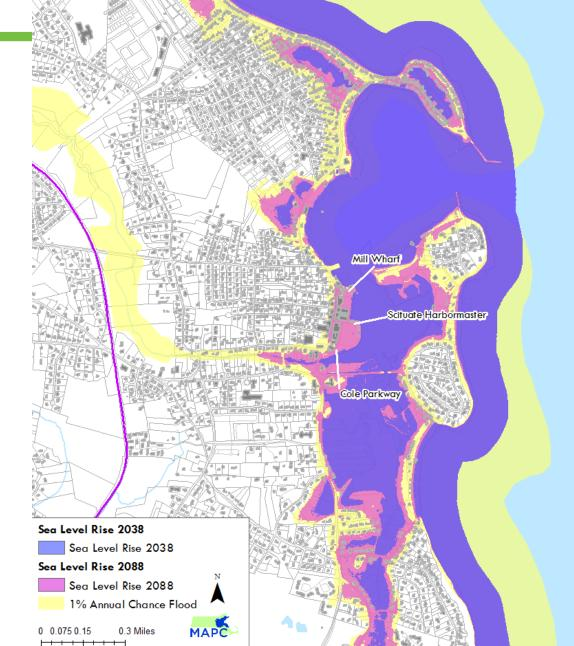
Comparison

Current **Future (2038) Future (2088)**



Scituate Harbor Resiliency Master Plan

Scituate Harbor Resiliency Current and Future Flood Zones



How urgent do you feel coastal flooding issues are?

Least urgent

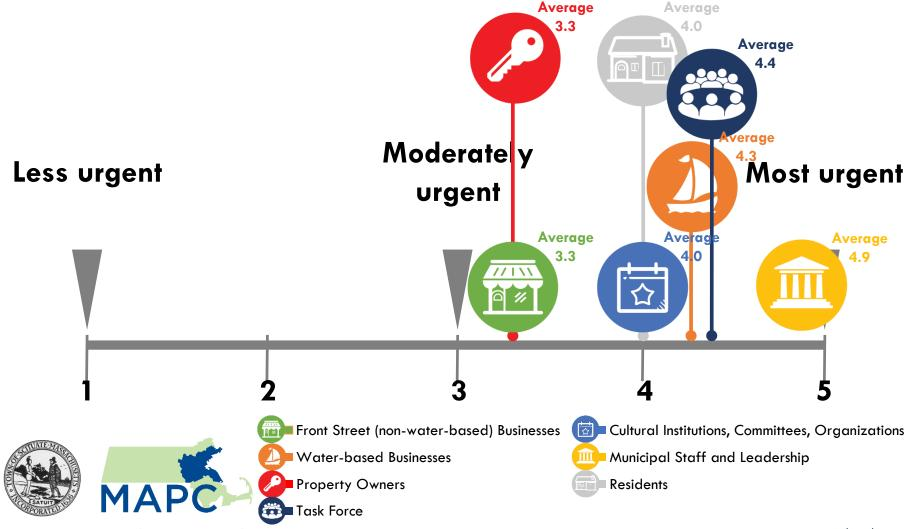
Less urgent

Moderately urgent

More urgent

Most urgent

HOW URGENT DO YOU FEEL COASTAL FLOODING ISSUES ARE?



What should be done collectively to protect Scituate Harbor?

Very little, it is a lost cause

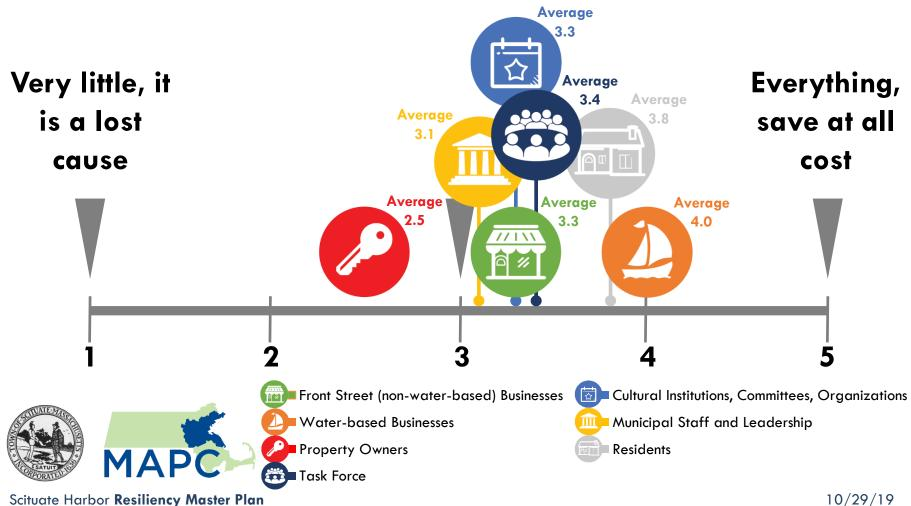
Minimal improvements

Strategic investments, that have other benefits

Substantial improvements

Everything, save at all cost

WHAT SHOULD BE DONE COLLECTIVELY **TO PROTECT SCITUATE HARBOR?**



What would you do to protect Scituate Harbor?

Will not spend my money

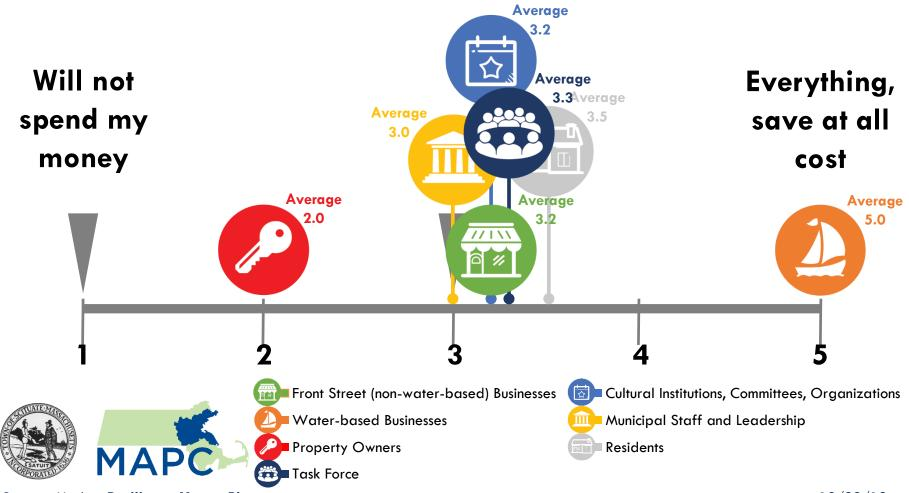
Would make minor investments

Continuously evaluate cost and benefit

Would make substantial investments

Everything, save at all cost

WHAT WOULD YOU DO TO PROTECT SCITUATE HARBOR?

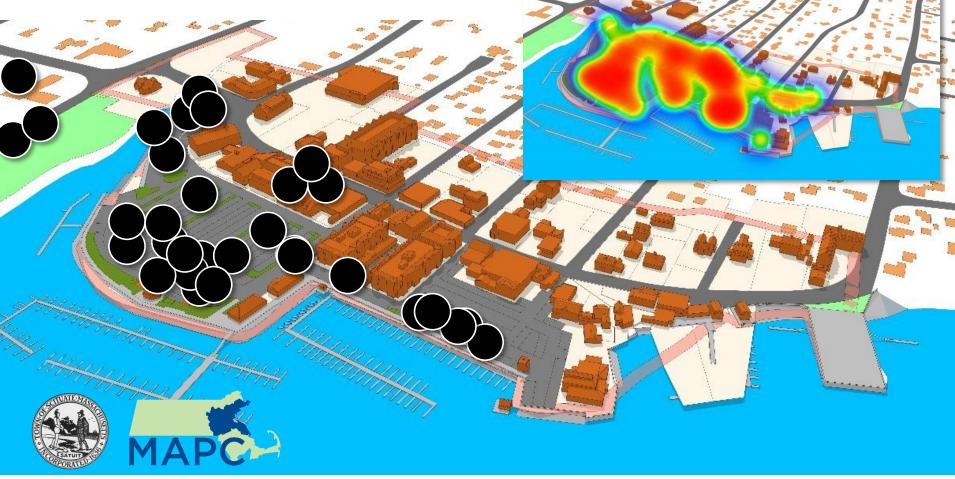


WHERE HAVE YOU SEEN THE BIGGEST ISSUES WITH FREQUENT FLOODING?



WHERE HAVE YOU SEEN THE BIGGEST ISSUES WITH FREQUENT

FLOODING?



Defining the challenges and opportunitie



e Harbor Resiliency I

hoto: Scituate Wicked Local 10/29/19

sone.

ERY

Previous Studies

- Building a Resilient Scituate: Climate
 Vulnerability and Action Plan, 2018
- Scituate Zoning Bylaw Audit, 2017
- South Shore Chamber of Commerce Regional Development Strategy, 2017
- Harbor Parking Management Plan, 2016
- Scituate Natural Hazard Mitigation Plan, 2016
- Scituate Harbor Cultural District, 2015
- Scituate Housing Production Plan, 2015
- Harbor Parking Study, 2015
- Water Conservation Plan, 2015

Case Studies

- Scituate Economic Development Plan, 2014
- Harbor Planning and Streetscape Plan, 2003
- Scituate Wastewater Master Plan
- Zoning Regulations, floodplain regulations, and other land use codes
- Wayfinding Program, on-going
- Civic organization initiatives (Community Preservation Act, Affordable Housing Trust, Cultural District, SCC, HBA, etc.)

- Boston Climate Ready Neighborhood Planning: East Boston and others
- NYC Planning Resilient Neighborhoods: Sheepshead Bay and others
- Estes Park Downtown Plan: A Vision for a Resilient Future



Existing Challenges and Opportunities

Property Inventory and Map



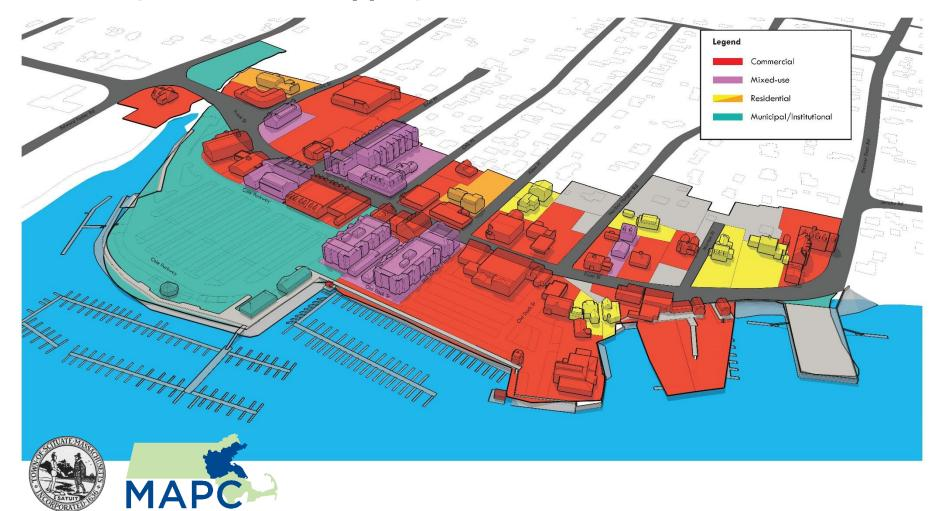
Existing Challenges and Opportunities

Business Inventory and Map



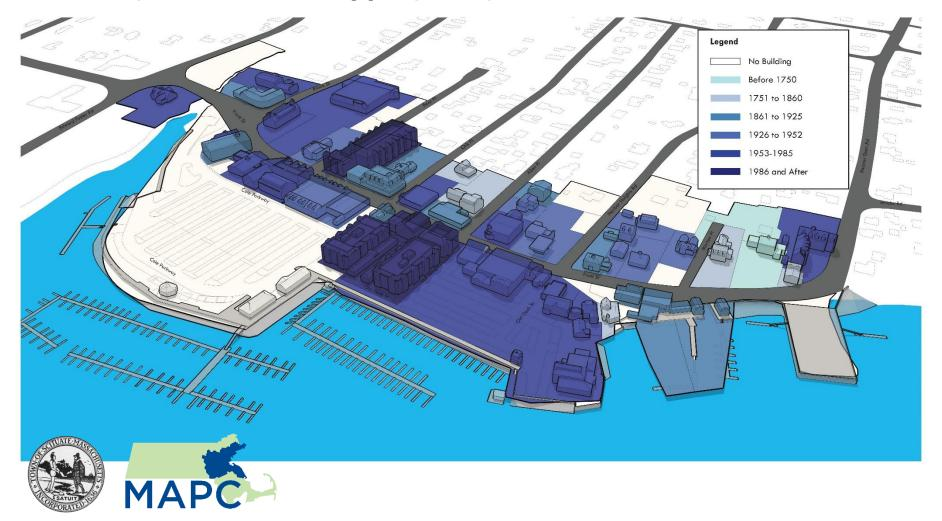
Existing Challenges and Opportunities

Existing Conditions Mapping – Land Use



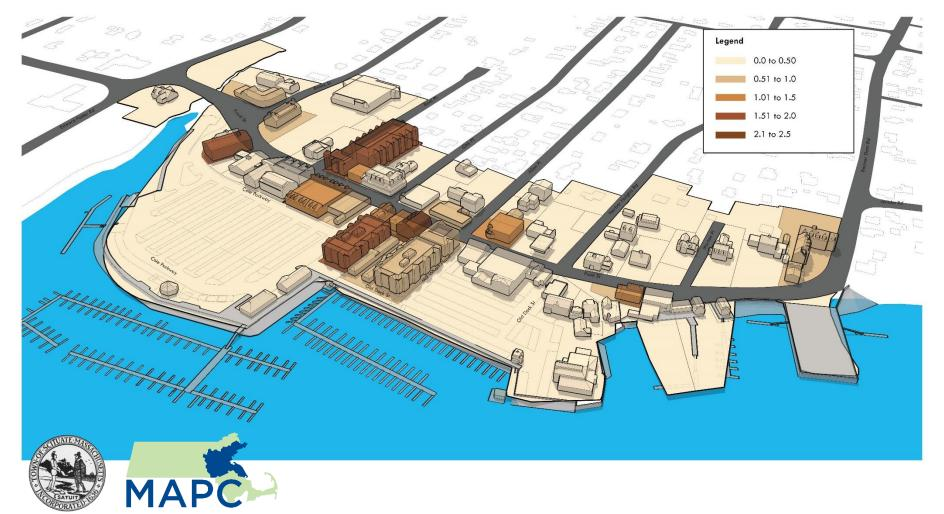
Existing Challenges and Opportunities

Existing Conditions Mapping – Age of Structures



Existing Challenges and Opportunities

Existing Conditions Mapping – Density of Structures (FAR)



Existing Challenges and Opportunities

Existing Conditions Mapping – Size of Properties



What is not working well today in Scituate Harbor?

Start the presentation to see live content. Still no live content? Install the app or get help at PollEv.com/app

What is working well today in Scituate Harbor?

Start the presentation to see live content. Still no live content? Install the app or get help at PollEv.com/app

What is most important for the future of Scituate Harbor?

Start the presentation to see live content. Still no live content? Install the app or get help at PollEv.com/app

Action planning: Discussing potential solutions






Photo: Scituate Harbor Business Association

New Bedford

• Hurricane Protection Barrier







Image credit: US Army Corps of Engineers

New Bedford

• Hurricane Protection Barrier

Image credit: Jesse Costa/WBUR



Scituate Harbor Resiliency Master Plan

10/29/

New Bedford

Hurricane Protection Barrier

Image credit: Jesse Costa/WBUR





MS 0193PC



• Hingham Harbor Resilience Investments









Hingham

• Hingham Harbor Resilience Investments

a series

-



whol Resiliency Minster Plan

APC

Netherlands

• River Park Nijmegen on the Waal



Image credit: RWS



Image credit: Johan Roerink

Netherlands
• River Park Nijmegen on the Waal


I HA TRANK

Image credit: Roberto Maldeno



Boston

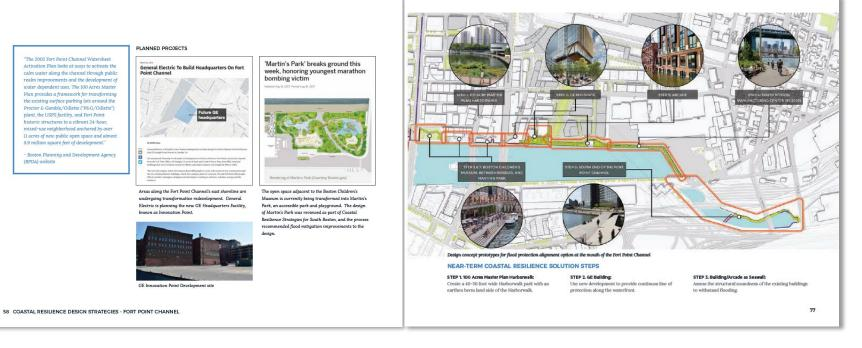
- Climate Ready Boston and neighborhood resilience plans
- Coastal Resilience Solutions for South Boston Final Report October 2018






Boston

- Climate Ready Boston and neighborhood resilience plans
- Coastal Resilience Solutions for South Boston Final Report October 2018





Boston, Martin Richard Park




Before

After resilience and park improvements



Boston, Martin Richard Park





ate Harbor Resiliency Master Plan

MAPCH

Boston, Martin Richard Park

Image credit: Boston Herald



Scituate Harbor Resiliency Master Plan

Potential Solutions Inventory



















Scituate Harbor Resiliency Master Plan

Open Ocean Adaptation

- Fortification (outer/inner harbor barrier, hurricane gate)
- Attenuation (wave attenuation/dampers)

Coastal/Harbor Adaptation

- Fortification (sea wall, boulders, sheet piling)
- Attenuation (beach nourishment, living shorelines, oyster reefs, break waters)
- Elevated (earthen berms, elevated harbor walk)

Land Adaptation

- Fortification (flood proofing buildings/infrastructure)
- Elevated (elevate buildings/infrastructure, utilities)
- Accommodate (floodable buildings/infrastructure, flood diversions)
- Migrate (buy-out, relocation, zoning changes)

Potential solutions matrix:

Calegory	Potential Investment \$\$\$\$	Potential Environmental Impact	Public or Private Funding	Example
g Open Ocean Adaptation				
Fortification (outer/inner harbor barrier, hurricane gate)	\$ \$ \$ \$		Public or Private Funding	
Attenuation (wave attenuation/dampers)	\$ \$ \$ \$	Millio Millio Millio	Public or Private Funding	
差 Coastal/Harbor Adaptation				
Fortification (sea wall, boulders, sheet piling)	\$ \$ \$ \$		Public or Private Funding	
Attenuation (beach nourishment, living shorelines, oyster reefs, break waters)	\$ \$ \$ \$		Public or Private Funding	
Elevated (earthen berms, elevated harborwalk)	\$ \$ \$ \$		Public or Private Funding	
Land Adaptation				
Fortification (flood proofing buildings/infrastructure)	\$ \$ \$ \$	2 mile	Private Funding	
Elevated (elevate buildings/infrastructure, utilities)	\$ \$ \$ \$	4000-4 4000-4 4000-4	Public or Private Funding	
Accommodate (floodable buildings/infrastructure, flood diversions)	\$ \$ \$ \$		Public or Private Funding	35.
Migrate (buy-out, relocation, zoning changes)	\$ \$ \$ \$	emer emer	Public Funding	

Scituate Harbor Resiliency Master Plan

MAPC

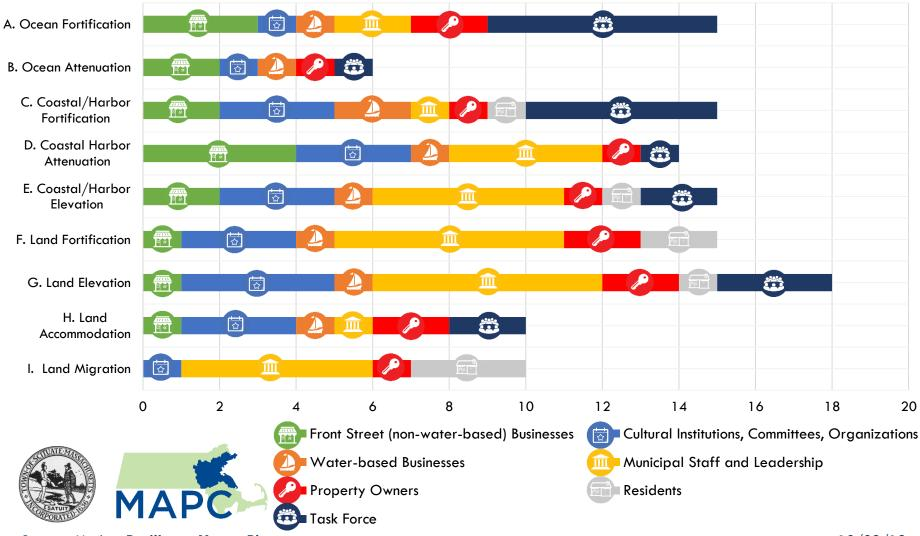
Potential solutions diagram:





Focus Group Results

Which types of solutions do you think are most appropriate?



Open Discussion and Next Steps

688.000



Herbor Resiliency Master Plan

Photo: Scituate Harbor Business Association

107277

Scituate Harbor Resiliency Master Plan

Next Steps and how to stay involved

- Task Force Meeting (November)
- Community Open House (December)
- **Project Website:** https://www.mapc.org/resource-library/resilient-scituate-harbor/



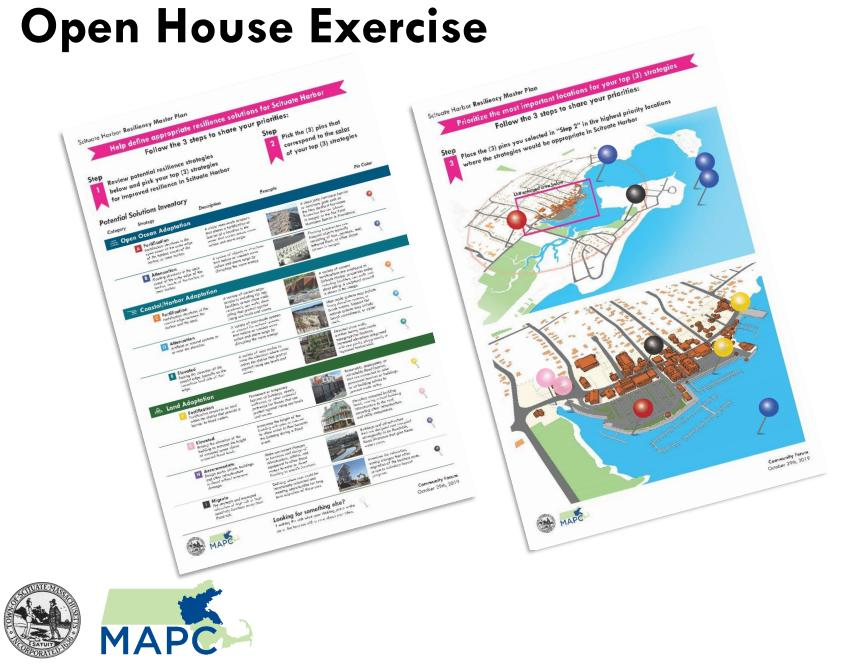
Project website

https://www.mapc.org/resource-library/resilient-scituate-harbor/



Next Steps

	Year/Month													
Task	2019					-				2020				
	05	06	07	08	09	10	11	12	01	02	03	04	05	06
Task 1 — Existing Conditions		1			I.	I	I	I	1	I	I	I	I	I
Task 2 – Review of Relevant Plans and Policies				I	I	I	I	I	I	I	I	I	I	I
Task 3 – Resiliency Assessment and Action Plan	I	I	I					•	I	I	I	I	I	I
Task 4 – Vision Plans/Zoning Amendments				I								I		l
Task 5 – Implementation Plan	I.	I.	I	I	I		I	I	I.					
Task 6 – Community Engagement	Preparation and Engagement					More Public-facing Engagement								
Task Force Meetings	I		I						I					
Community Engagement Meetings							I					I		
MAI	Community Meeting and Board/Committee Presentations Community Open House													
Scituate Harbor Resiliency Master Plan						Focus Group Meetings 10/29						10/29/1		



Scituate Harbor Resiliency Master Plan

Community Forum October 29th, 2019



Scituate Harbor Resiliency Master Plan

Photo: Town of Scituate Harbormaster