# MassDOT Shared Streets and Spaces Program

A Quick-Launch/ Quick-Build Municipal Funding Program

City of Waltham, MA, Moody Street Closure; Abby Auld

## Shared Streets and Spaces Program



Quick-launch/quick-build grants to improve sidewalks, curbs, streets, on-street parking spaces, and offstreet parking lots in support of public health, safe mobility, and renewed commerce

Town of Arlington, MA: Wicked Local Staff

# Goals



### Shared Streets and Spaces

Support increased rates of walking and/or biking by increasing safety and enabling physical distancing



**Outdoor Dining and Commerce** 

Calm roadways, modifying sidewalks and streets, and/or repurposing on-or-off-street parking to better support curbside/sidewalk/street retail and dining

**Better Buses** 

Expand bus stops and lanes dedicated for bus travel



Safe Routes to School

Create safe routes to school through safer walking and biking networks and lowered vehicle speeds

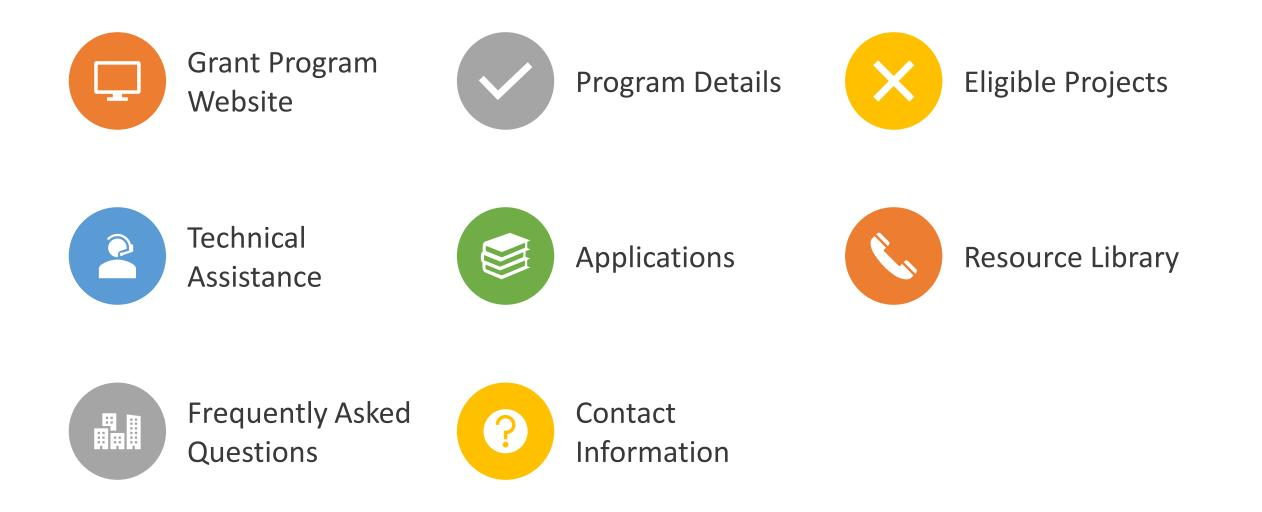
## Application Now Live

Calling all cities and towns to apply <u>https://www.mass.gov/shared-</u> <u>streets-and-spaces-grant-program</u>



Beacon Street, Brookline, MA; Brookline Transportation Dept.





## Technical Assistance

- MassDOT is partnering with the Barr Foundation to provide technical assistance support to cities and town interested in rapidly transforming their streets to facilitate responsible public health practices
- Technical assistance includes project identification, development of conceptual and/or quick-build design, and safety evaluation, including American with Disabilities Act considerations



## Website for Grant

Shared Streets and Spaces Grant Program

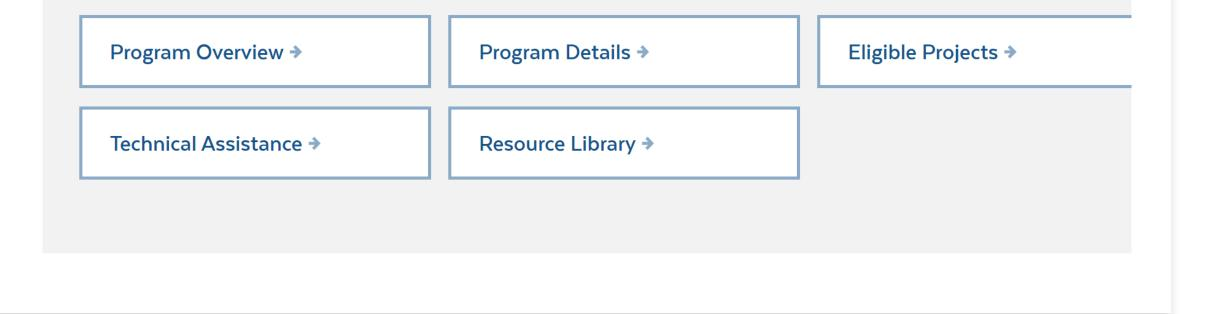
A Quick-Launch/Quick-Build Municipal Funding Program

The Massachusetts Department of Transportation's Shared Streets and Spaces quicklaunch/quick-build grant program will provide grants as small as \$5,000 and as large as \$300,000 for cities and towns to quickly implement or expand improvements to sidewalks, curbs, streets, on-street parking spaces and off-street parking lots in support of public health, safe mobility, and renewed commerce in their communities. OFFERED BY

Massachusetts Department of Transportation →

#### https://www.mass.gov/shared-streets-and-spaces-grant-program

### What you need to know



### Website Glossary

https://www.mass.gov/shared-streets-and-spaces-grant-program

# Program Details

- MassDOT has allocated \$5 million for 100-day program
- Award size: \$5,000-\$300,000
- Applications accepted from June 22 Sept. 29
- Improvements can be temporary/pilots or have potential to be permanent changes
- Responses within 14 business days
- Must be built and used this Summer and Fall



# Eligible Projects

### Project types:

- 1. Shared Streets and Spaces
- 2. Outdoor Dining and Commerce
- 3. Better Buses
- 4. Safe Routes to School

Proposals must include at least one project type and two elements



### Project Type 1: Shared Streets and Spaces

#### Elements

- Converted neighborhood streets for exclusive/ shared use by people walking/ biking
- Temporary expansion of sidewalks using movable elements such as cones, sawhorses, etc.
- Safety, traffic calming and speed reduction measures
- Modified traffic signals
- Protected bicycle lanes, bicycle parking, signage, pavement markings
- New and/or expanded infrastructure and capital start-up costs for bicycle and scooter sharing networks
- Accessibility upgrades to curb-ramps, crosswalks, and/or related facilities
- Contiguous walking and/or biking corridors among neighborhoods and/ or destinations



### Project Type 2: *Outdoor Dining and Commerce*

Elements:

- Repurposed/ expanded portions of street, curbs, and/or sidewalks to create more space for pedestrians, retail activity, dining, and community programming
- Repurposed parking areas on and off-street for walking recreation, outdoor seating, retail and/or dining



### Project Type 3: *Better Buses*

Elements:

- Dedicated bus lanes
- Transit signal priority
- Bus stops and related facilities and infrastructure



### Project Type 4: Safe Routes to School

Elements:

- Converted neighborhood streets for exclusive and/or shared use by people walking and/or biking
- Signage, crosswalks
- Delineated areas for safe child drop-off and pickup



### Project Type 5: Innovation

Any other project types not identified here that reimagine and repurpose streets, sidewalks, curbs, and parking areas for safer walking, biking, retail, dining, and/or other civic purposes will be considered



# Applications May Not



Include construction or reconstruction of sidewalks and roads



Detour or suspend public transit in the area of the proposed project



Impeded the use of travel routes by people with disabilities or violate the Americans with Disabilities Act or the requirements of the Massachusetts Architectural Access Board



Repurpose parks or parkland for transportation purposes

# Scoring Criteria

Project meets program goals



Proposed project includes required Project Type(s) and Project Elements



Extra Credit for Quick Launch: Implementation within 15 to 30 days



Extra Credit for Permanence: Strong potential to be made permanent or inform permanent change



Extra Credit for Equity: Located in a Census Block Group identified by the Regional Planning Agency as an Environmental Justice Area

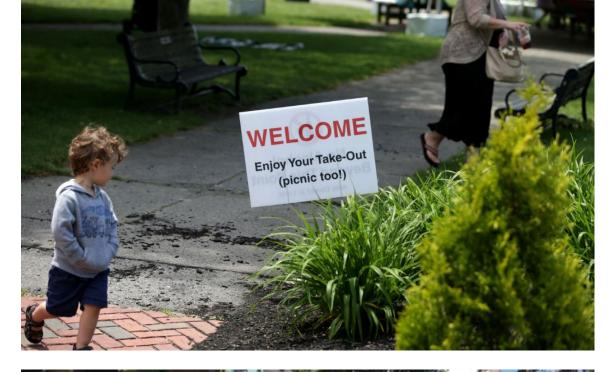


Extra Credit for Bus Lanes: Includes a dedicated bus lane

# What You Need for Application

- Project goal of 1-2 sentences
- Explanation of benefits and how those will meet goal of program
- Description and project location (GPS coordinates)
- Confirmation of ownership/ control of the relevant municipal infrastructure and indication of any Commonwealth-owned infrastructure being integral to the proposed project
- Demonstrated compliance with safety and accessibilityrelated regulations (ADA and MAAB)
- Explanation of whether the project is intended to be temporary or to pilot a potentially permanent change
- Description of roles and responsibilities of applicant
- Project timeline, with milestones, and a project budget


Top to Bottom: Town of Needham, Outdoor Dining Spaces in Town Common; Jonathan Wiggs/ Globe staff. Town of Brookline, Parklet in Coolidge Corner; Transportation Dept.





### Eligible Expenses

- Planning, outreach, evaluation
- Purchase of materials for signage, temporary installations, etc.
- Labor
- Associated operating costs



Left to right: Dedham, MA (Kate Fichter), Summer St. Bus Lane, Boston (MBTA), Cones and Temp. Signage (Solomon Foundation)

## Materials To Be Considered:

Inexpensive and readily available materials

- Traffic cones
- Temporary plastic barriers
- Flexible delineators
- Planters
- Paint

Materials can be purchased or leased. Materials purchased using funds from this program become property of the municipality.





**CITY OF TAMPA'S** 



ECONOMIC RECOVERY PLAN

# Resource Library on Website

COVID-19: Transportation Repsonse Center (NACTO) MAPC: COVID-19 Work and Resources Interim Design Strategies (NACTO) Lift Up Economic Recovery Plan, A Guide for Expanded Restaurant + Retail Space (City of Tampa) Manual on Uniform Traffic Control Devices, Part 6 – Temporary Traffic Control (FHWA) Quick-Build Program (Burlington, Vermont) Streets for Pandemic Response and Recovery (NATCO) Tactical Urbanists Guie to Materials and Design **Toole Design StreetMix** Building a New Future Together (MAPC)

Parklet and Streatery Design Standards (Spokane, Washington)

### Barr Foundation Technical Assistance Service Providers

Kittelson: Conor Semler <u>–csemler@kittelson.com</u>

Stantec: Ralph DeNisco – <u>Ralph.DeNisco@stantec.com</u> Jason Schrieber – <u>Jason.Schrieber@stantec.com</u>

Toole Design Group: Jason DeGray – <u>jdegray@tooledesign.com</u> Lydia Hausle <u>–lhausle@tooledesign.com</u>

More information on program website

Top to Bottom: Arlington Dedicated Bus Lane; MBTA/ Stuart Street Bike Lane; Adam Castiglioni







# Solomon Foundation

Available as a thought partner to test ideas and can make funding available for other types of consultants and supports, if needed, to supplement technical and engineering assistance.

Visit:

https://www.solomonfoundation.org/streetsforrecovery/

#### Contact:

Allison Burson: <u>allisonburson@solomonfoundation.org</u> Herb Nolan: <u>herbnolan@solomonfoundation.org</u>

Top to Botton: Shared Street Pilot, Arlington, MA; Soloman Foundation. Stuart Street Bike Lane, Boston, MA; Adam Castiglioni

## All Funding Programs

#### Municipal Funding:

MassDOT - Shared Streets and Spaces

Non-Municipal Funding (Non-Profits and Community Groups): <u>MassDevelopment – Commonwealth Places</u> COVID-19 Response Round: Resurgent Places

*Municipal & Non-Profit Funding:* Solomon Foundation – Streets for Recovery



### Top FAQs

#### Who can apply for this grant?

Only municipalities. Non-profits and community groups may be eligible to apply for a grant offered through MassDevelopment: <u>MassDevelopment – Commonwealth Places</u> <u>COVID-19 Response Round: Resurgent Places</u>

## Proposed project includes the construction of a sidewalk. Does this qualify?


Successful projects under the program are those that can be implemented quickly, flexibly, at low cost, and without reconstruction of roadways. Proposals which entail reconstruction of sidewalks, roads or curbs may be more suited

to other MassDOT funding opportunities such as the Complete Streets program. More information on this program can be found here:

https://www.mass.gov/complete-streets-funding-

#### program





# Questions?

### Please send all inquiries to sharedstreets@dot.state.ma.us

Left to Right: City of Brookline (Transportation Dept.), City of Somerville, MA, City of Brookline, MA (Transportation Dept.)